Hydrology Report - March 2023

UPDATE ON DISCUSSIONS

General Update on Negotiations for Near Term Actions

The Secretary of the Interior's office issued a Register Notice for the preparation of a Supplemental Environmental Impact Statement (SEIS) to revise the December 2007 Record of Decision for the 2007 Interim Guidelines (Interim Guidelines) to create additional operational flexibility over the next few years, including potentially releasing less than 7 million-acre feet from Glen Canyon Dam. Proposals from the Basin States were due to Reclamation by January 31, 2023, to provide Reclamation sufficient time to analyze them and prepare a draft SEIS in spring. Unfortunately, the 7 Basin States were unable to submit a unified proposal to Reclamation by that deadline. Reclamation received a six-Basin State "Consensus Based Modeling Alternative" (CBMA) from Nevada, Arizona, Colorado, Utah, New Mexico, and Wyoming and a separate proposal from California on January 31, 2023. Both proposals seek to protect Lake Powell elevation at 3500ft and Lake Mead elevation at 1000ft. However, unlike the California proposal, the CBMA includes modeling for approximately 1.5MAF of lower basin evaporation and system losses or what is referred to as "Infrastructure Protection Volumes" and additional reduction volumes above those proposed in the California proposal.

Despite the submittal of separate proposals between the 6 Basin States and California, the States are continuing to negotiate to develop common ground. Reclamation is intending to publish a draft SEIS in April and a final SEIS by the end of summer.

HYDROLOGY UPDATE

• Upper Basin precipitation and Temperature

February started off slow with very little precipitation, but a large storm near the end of the month helped get upper basin precipitation above average. February received 102% of average precipitation for the month bringing the cumulative precipitation to 118% of average for the year. Upper basin temperatures in February were 3-5 degrees below normal.

• Upper Basin Snowpack and runoff

Current basin snowpack accumulation is 129% of the seasonal median. On February 23, snowpack exceeded the peak which normally occurs in April. The runoff for the year is forecasted at 113% of average due to above average snowpack conditions.

• Current reservoir status

As of March 6, 2023, Lake Mead is at a current elevation of 1,046.9 feet and has about 7.5 million acre-feet in storage (29% capacity). As of March 6, 2023, Lake Powell is at a current elevation of 3,520.8 feet and has about 5.3 million acre-feet in storage (23% capacity). Since this time last year, Lake Mead has decreased in elevation about 20 feet and Lake Powell has decreased about 6 feet. Total system storage for the upper and lower basin is around 19.0 million acre-feet (32% capacity).

• 2023 Reservoir Operations and Drought Operations

In calendar year 2023, there is a Level 2a shortage under the 2007 Guidelines and there is a required Drought Contingency Plan contribution for Nevada and Arizona. Accordingly, in 2023, Nevada's consumptive use will be reduced by 17,000 acre-feet under the 2007 Interim Guidelines and Nevada will make a Drought Contingency Plan contribution of 8,000 acre-feet. Arizona and Mexico are also required to take shortage and make a water savings contribution in 2023. Those amounts are significantly larger than Nevada's obligations. The total combined volumes for Arizona, Nevada, and Mexico are 721,000 acre-feet in calendar year 2023, which will save the equivalent of about 10 feet in elevation in Lake Mead. The reductions and contributions for calendar year 2023 are highlighted in Figure 1.

Lake Mead Elevation (feet msl)	2007 Interim Guidelines Shortages		Minute 323 Delivery Reductions	Total Combined Reductions	DCP Water Savings Contributions		Binational Water Scarcity Contingency Plan Savings	Combined Volumes by Country US: (2007 Interim Guidelines Shortages + DCP Contributions) Mexico: (Minute 323 Delivery Reductions + Binational Water Scarcity Contingency Plan Savings)				Total Combined Volumes		
	AZ	NV	Mexico	Lower Basin States + Mexico	AZ	NV	CA	Mexico	AZ Total	NV Total	CA Total	Lower Basin States Total	Mexico Total	Lower Basin States + Mexico
1,090 - 1,075	0	0	0	0	192	8	0	41	192	8	0	200	41	241
1,075 - 1,050	320	13	50	383	192	8	0	30	512	21	0	533	80	613
1,050 - 1,045	400	17	70	487	192	8	0	34	592	25	0	617	104	721
1,045 - 1,040	400	17	70	487	240	10	200	76	640	27	200	867	146	1,013
1,040 - 1,035	400	17	70	487	240	10	250	84	640	27	250	917	154	1,071
1,035 - 1,030	400	17	70	487	240	10	300	92	640	27	300	967	162	1,129
1,030 - 1,025	400	17	70	487	240	10	350	101	640	27	350	1,017	171	1,188
<1,025	480	20	125	625	240	10	350	150	720	30	350	1,100	275	1,375

Figure 1. The reductions and contributions for calendar year 2023.

Water Use in Southern Nevada

Southern Nevada's consumptive use in January of 2023 was 7,020 acre-feet, which is a 35.3% decrease in water use compared to last year. In 2022, southern Nevada consumed less Colorado River water than its 300,000 acrefeet entitlement: specifically, 55,393 (18%) acre feet less. The Southern Nevada Water Authority stored the unused water in Lake Mead to help maintain critical lake levels. This stored water is accessible to southern Nevada in the future if necessary. The Southern Nevada Water Authority has been aggressively reducing consumptive uses through turf removal and conservation programs allowing thus far over 2.3 million acre-feet in total to be stored for future use.

Reclamation's Lake Mead Projection²

Reclamation uses computer models to forecast reservoir elevations based on planned water use and anticipated runoff. Figure 2 shows that the February 24 Month Study is forecasting Lake Mead to end the calendar year between 1,033.4 and 1,020.6 feet in elevation.

Lake Mead End-of-Month Elevations

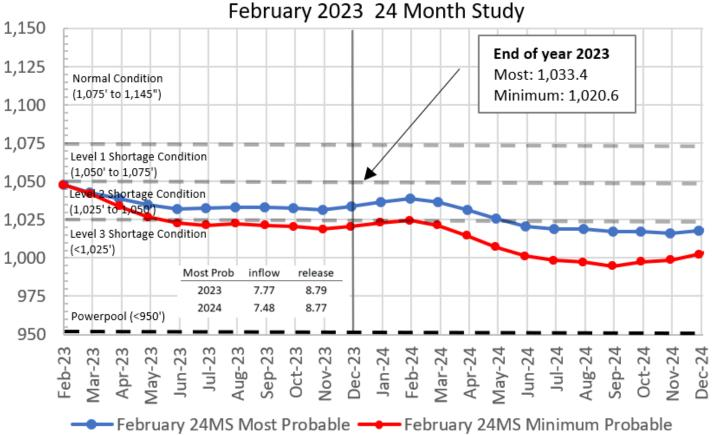


Figure 2. Reclamations February 24 Month Study projections for Lake Mead.

• Reclamation's Lake Powell Projection 2

Reclamations February 24 Month Study is forecasting Lake Powell's elevation to be between 3,550.8 and 3,537.2 feet by the end of the year (Figure 3).

Lake Powell End-of-Month Elevations February 2023 24 Month Study

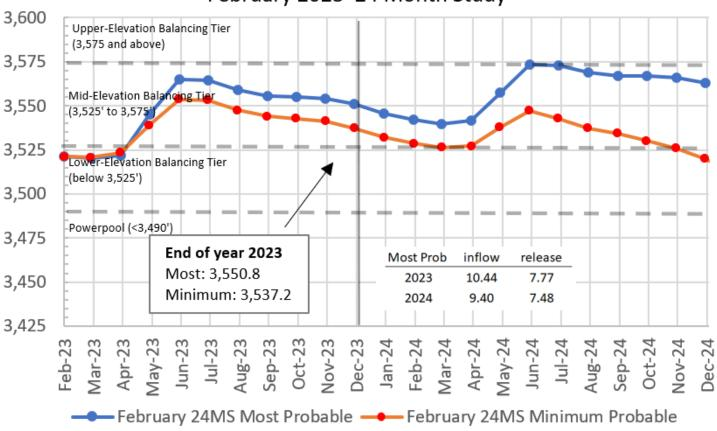


Figure 3. Reclamations February 24 Month Study projections for Lake Powell.

² Reclamation modeling assumes the current operational guidelines and planned conservation activities. Forecasts could improve by implementing additional actions.



Colorado River Commission of Nevada

Hydrology and River Updates

Warren Turkett

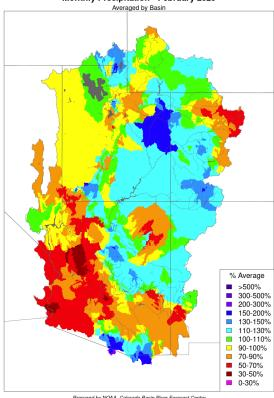
March 14, 2023





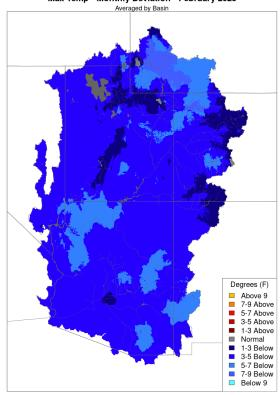
Precipitation and Temperature





Prepared by NOAA, Colorado Basin River Forecast Center

Max Temp - Monthly Deviation - February 2023

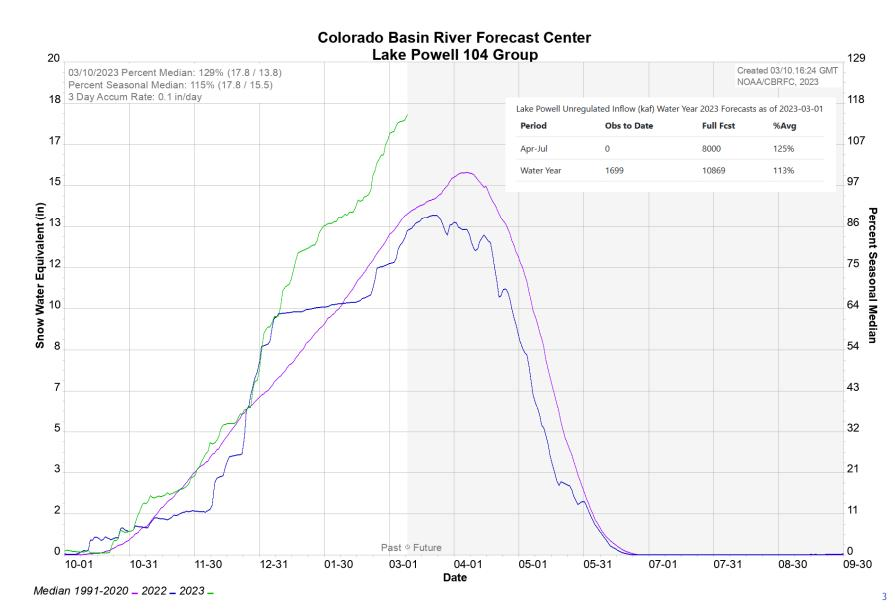


Prepared by NOAA, Colorado Basin River Forecast Center Salt Lake City, Utah, www.cbrfc.noaa.gov

Lake Powell %Average Precipitation Water Year 2023

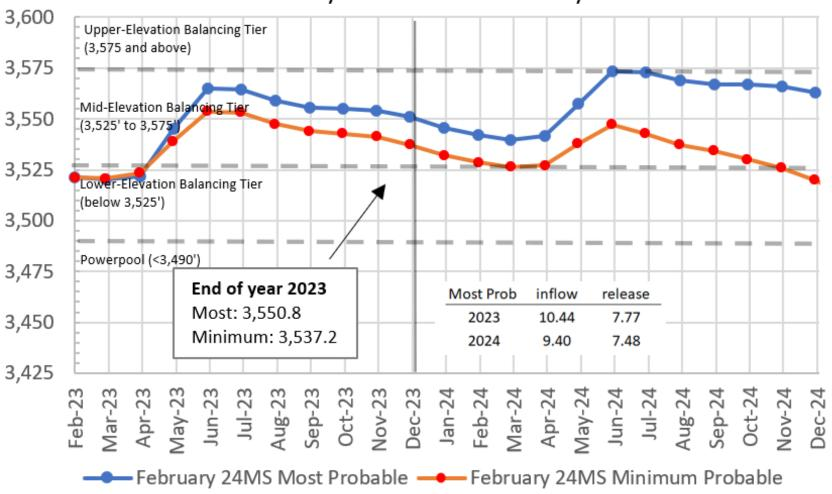
Area	Oct	Nov	Dec	Jan	Feb	Water Year
UC-Powell	84	82	152	170	102	118







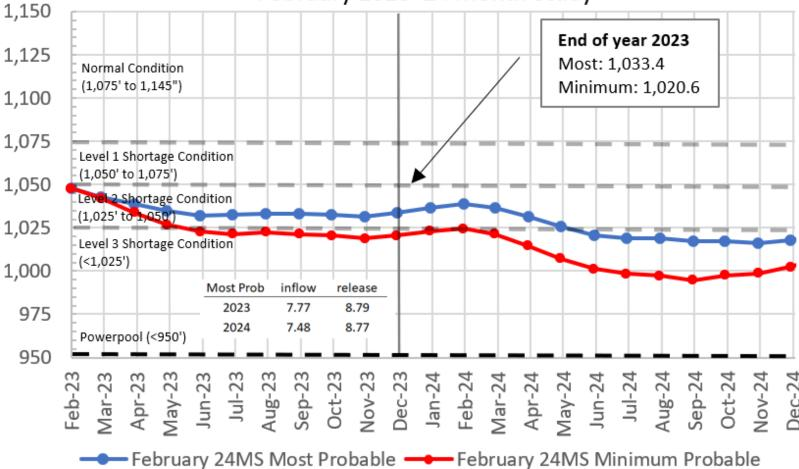
Lake Powell End-of-Month Elevations February 2023 24 Month Study





Lake Mead End-of-Month Elevations

February 2023 24 Month Study





Negotiations and Updates

Supplemental Environmental Impact Statement for 2007 Guidelines

- 6 Basin States (Nevada, Arizona, Colorado, Utah, New Mexico, Wyoming) submitted a Consensus Based Modeling Alternative (CBMA) to Reclamation on January 31, 2023, proposing a robust set of modeling assumptions for Reclamation to evaluate and incorporate in the development of the SEIS.
- California submitted a separate alternative for Reclamation to consider on January 31, 2023, that differs from the above 6 state proposal most particularly in the absence of approximately 1.5 MAF of infrastructure protection volume assessments based on evaporation and system losses in the lower basin.
- Both the 6-State CBMA and the California alternative seek to protect Lake Powell and Lake Mead at 3500 and 1000 feet respectively.
- Reclamation plans to consider the submitted proposals and issue a draft SEIS in April, allow for a public comment period and publish a Record of Decision to be released over the summer.
- Despite the current proposal differences, the 7 basin states are still continuing to negotiate towards a 7-state consensus alternative.